## WELCOME



## **DNRC Mission**



#### **DNRC** includes five divisions

- Director's Office
- Conservation and Resource Development
- Forestry
- Trust Land Management Division
- Water Resources

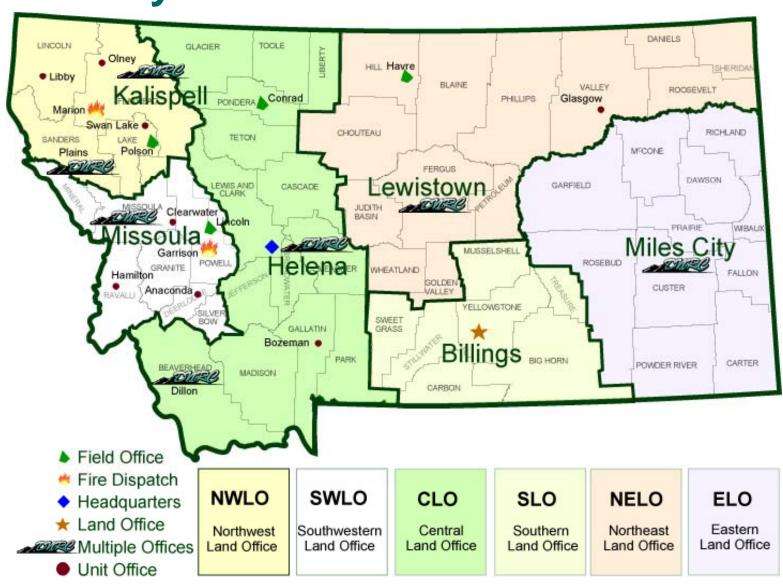
#### **Administratively Attached to DNRC**

- Board of Oil and Gas Conservation
- Reserved Water Rights Compact Commission

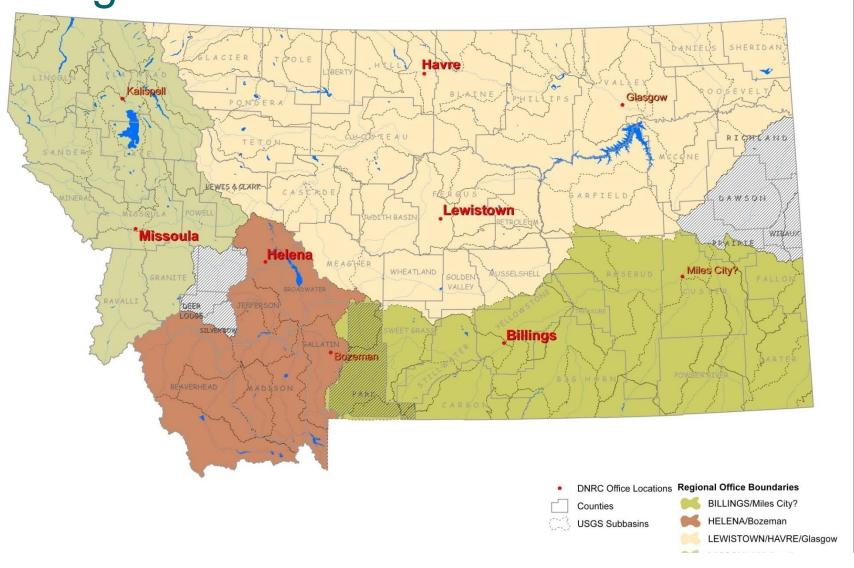
### **DNRC Field Operations**

DNRC has over 500 employees located in 40 offices in 28 communities throughout Montana

## DNRC Field OperationsForestry and Trust Land Offices



## Water Resources Division regional office boundaries

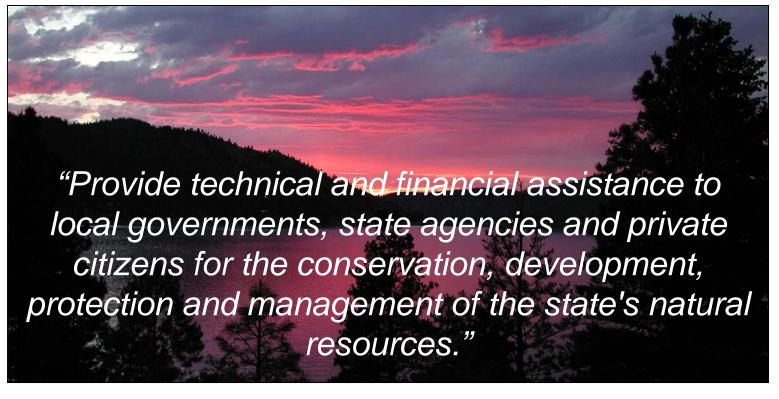


#### **Director's Office Services**

- Fiscal management
- Information Services
  - IT services
  - Publications
  - Public Information
  - Video conferencing
  - Geographic Information Systems
- Legal services
- Human Resources and training
- Procurement & Contracting
- Trust Revenue Collection & Distribution



# **Conservation and Resource Development Division**



#### **CARDD** bureaus

- Conservation Districts
- Resource Development
- Loans & Financial Management

#### Two advisory groups work with CARDD

- Resource Conservation Council
- Rangeland Resources Committee

#### **Conservation Districts**







## Resource Development Bureau

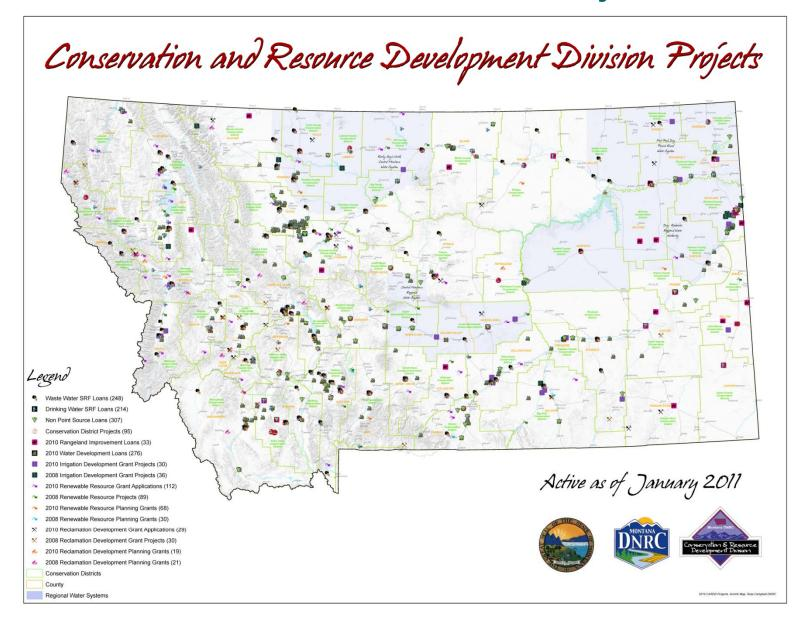




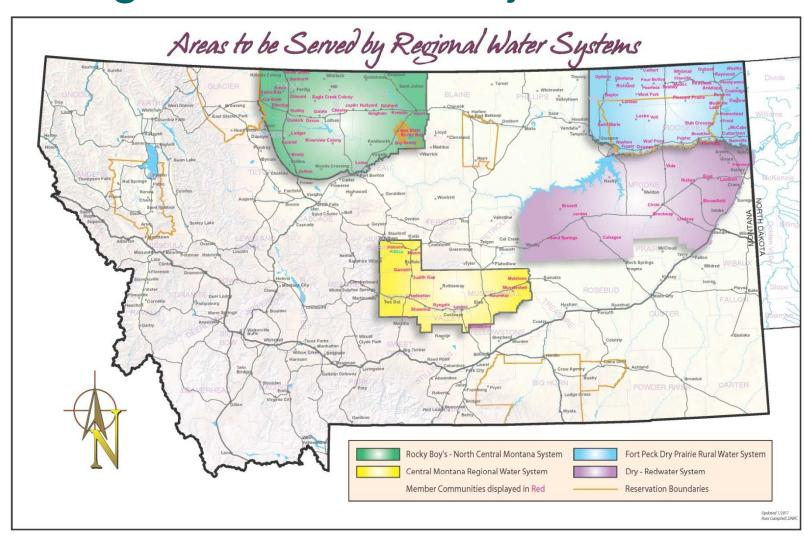




### Active Grant & Loan Projects



## Regional Water Projects





#### Loan & Financial Mgt. Bureau

- State Water Pollution Control Revolving Fund
- State Drinking Water Revolving Fund





## **Forestry Division**

"Ensure sustainability of Montana forests, rural lands, and communities through cooperative wildland fire protection, sound forest management practices, and by promoting a viable forest-based economy."



## **Forestry Division**

Forestry Assistance
Business Management
Forest Policy & Planning
Fire and Aviation Management





### **Forestry Assistance**



Urban & Community Forestry




Conservation Seedling Nursery



Forest Health

#### Post-fire rehabilitation





#### **Business Management**

- Fire suppression cost recovery
- Facilities management
- Grant management
- Administrative support



#### **Policy and Planning**

- Federal forest policy and planning
- Strategic planning for Forestry, Trust Lands divisions





**Fire and Aviation Management** 





Fire Suppression, Aviation, Training, Prevention, GIS, Equipment Development, and Communications







# Board of Oil and Gas Conservation Division

- Promotes Conservation
- Prevents Waste
- Protects Correlative Rights of All Owners

#### **Underground Injection Control Program**

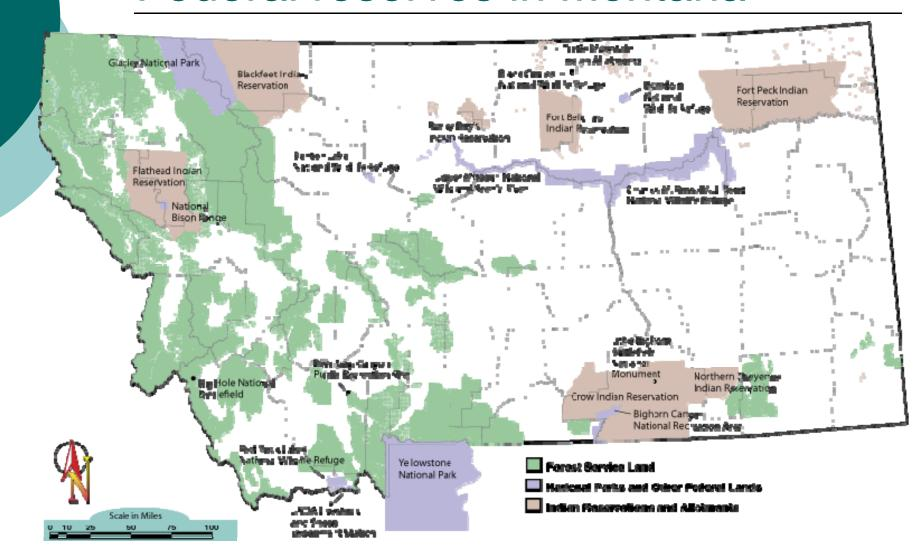




## Reserved Water Rights Compact Commission

Negotiates Reserved Water Rights with Montana Indian Tribes and Federal Government Agencies

#### Federal reserves in Montana



#### Staff Support Services

- Historical and Legal Research
- Research,
   Analysis, and
   Mapping of
   Soils, Irrigation
   and Hydrology



#### **RWRCC – Accomplishments**

Water Right Compacts Negotiated & Approved to date:

#### Six of Montana's Seven Indian Reservations

- Fort Peck, Northern Cheyenne, Rocky Boy's,
- Crow, Fort Belknap, & Blackfeet

#### Ten Federal Reservations

0

 National Parks, National Monuments, National Wildlife Refuges, National Recreation Areas, National Forest Reserves, and Research & Experiment Stations

#### **RWRCC – Sunset Pending**

- RWRCC Sunsets July 1, 2013
- Staff Transitions to Water Resources
   Division for Compact Implementation Tasks

#### Compacts Remaining to be Negotiated:

- Confederated Salish & Kootenai Tribes of the Flathead Reservation
- Charles M. Russell National Wildlife Refuge
- Upper Missouri River Breaks National Monument
- Turtle Mountain Band of Chippewa Indians

## Trust Land Vanagement Division

"Manage the State Trust Lands to produce revenues for the trust beneficiaries while considering environmental factors and protecting the future income-generating capacity of the land."



#### Trust Land Mgt. bureaus

- Agriculture and Grazing
- Forest Management
- Minerals Management
- Real Estate Management





#### **Trust Revenues FY 2010**

Net	Net
Distributable	Nondistributable
<u>Revenue</u>	<u>Revenue</u>
\$149,221,993	\$10,449,462
198,790	760
604,359	47,813
846,541	22,636
889,274	45,166
371,504	43,594
264,973	41,236
263,150	94,387
11,048	0
1,635,457	0
2,233	0
<u>2,233</u>	0
\$154,311,555	\$10,745,054
	Distributable Revenue \$149,221,993 198,790 604,359 846,541 889,274 371,504 264,973 263,150 11,048 1,635,457 2,233 2,233

<sup>\*</sup>Includes School Facility distribution

Trust Land activities generated approximately \$133.3 million of state's share of public school funding – about \$940 per pupil in FY 2010.



# **Agriculture and Grazing Management**

FY 10 revenues of \$18 million









# **Forest Management**

 Timber revenues of \$8 million and \$1.2 million in forest improvement fees, FY 2010









# **Minerals Management**

FY 2010 revenues of \$118 million



#### Real Estate Management





FY 2010 revenues of \$10.9 million

#### Water Resources Division

"Promotes and coordinates the wise use and conservation of Montana's water resources for current and future generations."

# State Water Projects Bureau













# Water Adjudication Bureau



· January 1, 1900, We the undersigned claime the water runing through this detch and flume to the extent of two thousand inches for agricultural purposes to be conveyed through this ditch and flume from this point to our respective farms, this ditch is taken out of the north side of Twisp about 6 miles from the mouth where copy of this is posted J. J. Gillihan le a. Simpson a. L. Tampson J. M. Brown Sam. M. Newby Filed for record fun 12' 1900 at 5:35 am. request of J. J. Gellehan Fred Oflacifica Recorded Jan 12 1900

# Water Management Bureau

- Watershed Management
- Protection of Montana's Water
- Protection and Use of Groundwater
- Water Resource Education
- Improvement of Statewide Water Management
- Drought Mitigation and Management

# **Water Operations Bureau**







# Water Rights Bureau

- Water rights records, database
- New water appropriations
- Water Right appropriation changes



